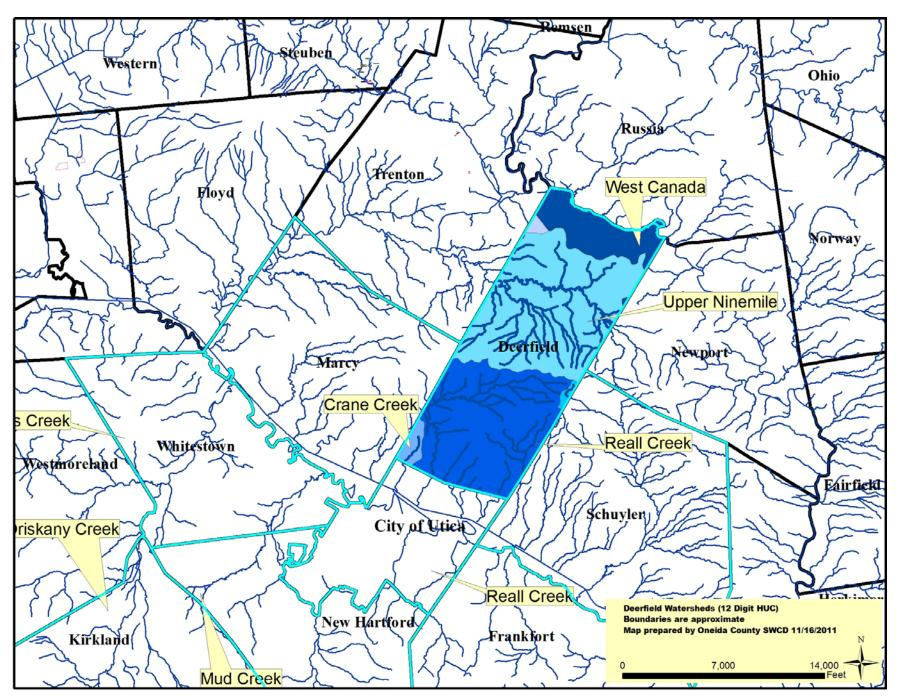
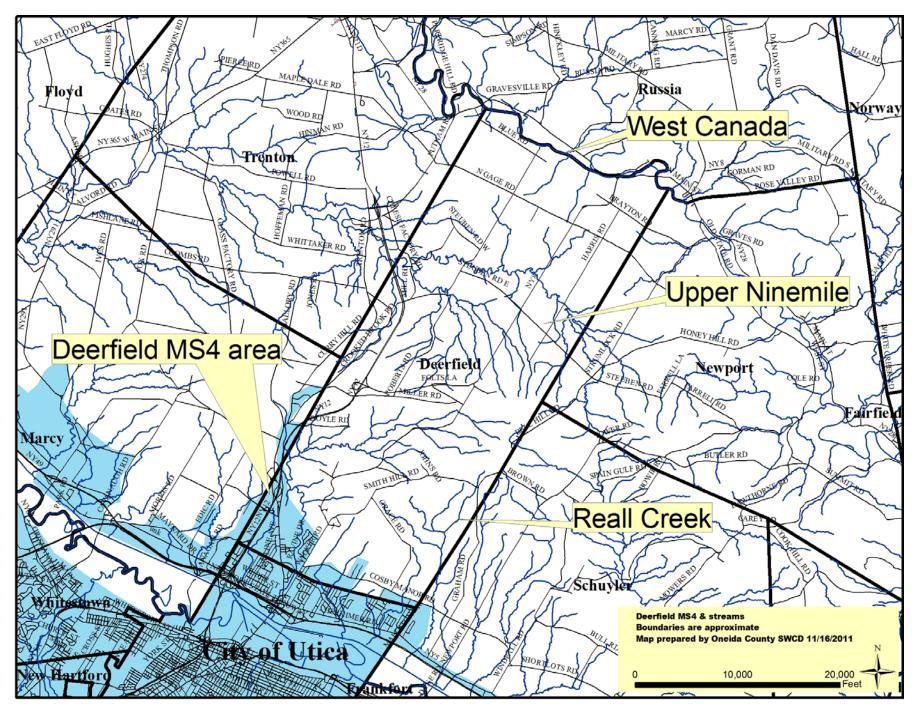


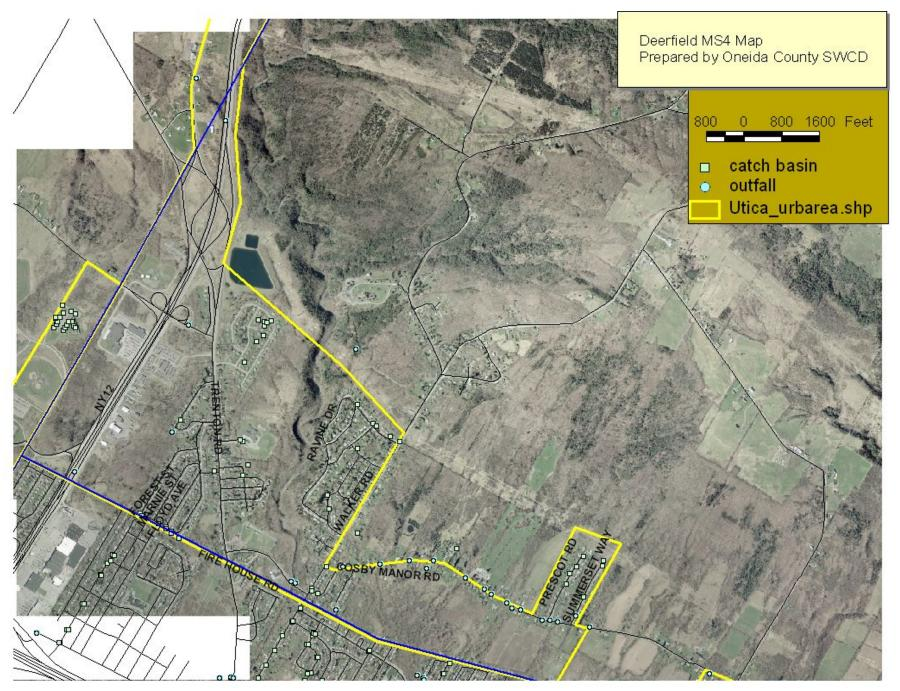
This map shows the watersheds in the Utica Urbanized Area using different shades of blue. The blue lines are the streams and tributaries that drain the watershed areas.



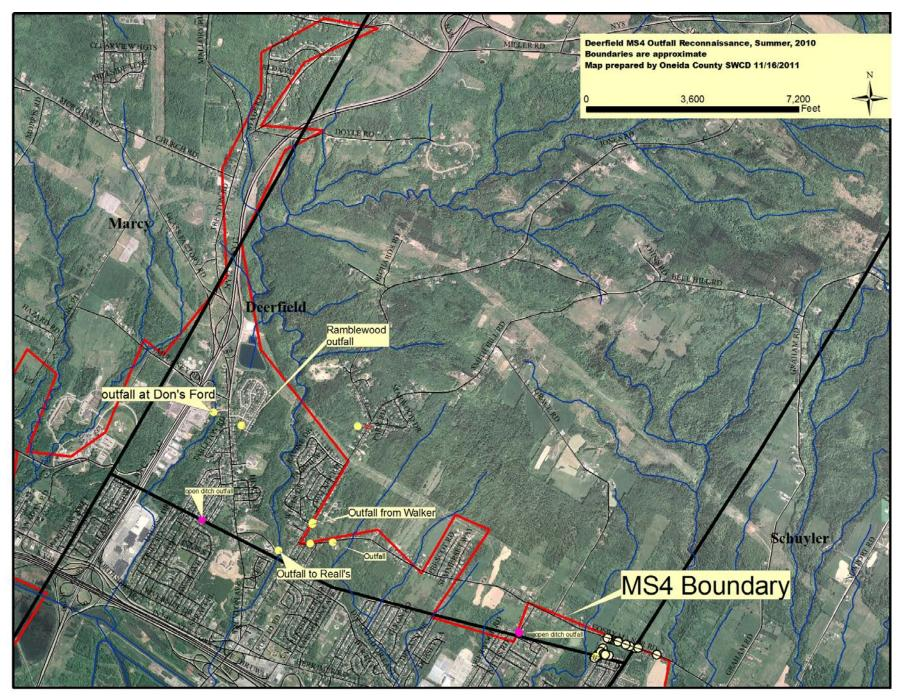
This map shows the watershed areas in the Town of Deerfield along with the streams that drain those watersheds. Deerfield's drainage is part of the Mohawk River Watershed.



This map shows the MS4 area and the streams in the Town of Deerfield.



Deerfield's Stormwater System was originally mapped in 2006 for location of catch basins and culverts.



Deerfield's outfalls were mapped in 2010 to determine their condition.